















### **Background**


Salisbury city centre is a fantastic place to live, visit and work. However, it has and continues to face challenges which threaten its vibrancy and the livelihoods of those that depend on it. Challenges such as:

- the nerve agent attack of 2018 impacting on the city's reputation
- changes in the economy and people's way of life resulting from the COVID-19 pandemic
- · wider changes in shopping habits affecting city centre retail.

The council endorsed the Salisbury Central Area Framework (CAF) in August 2020, a strategy to shape the future of the city centre and enable positive responses to these challenges. The CAF recommends initiatives and policies for the city centre to bring positive change to the city to make it an even more vibrant, attractive and sustainable place to live, work and visit.

In parallel with the preparation of the CAF, officers prepared and submitted a bid to central government under the Future High Streets Fund (FHSF) for funding to deliver some of the key aims recommended by the CAF.





A bid for £13.5 million was submitted in July 2020 and a provisional funding award was received in December 2020. The funding award was reduced to £9.4 million, necessitating a scope reduction. This meant that the extents of the scheme had to be reduced and certain items (e.g. murals and architectural lighting) had to be removed from scope. However plans are underway to bring these items back into scope with alternative funding or as a future phase. The final grant offer was received in June 2021 and the design work commenced a month later. The funding is split between the three projects as follows: Heritage Living £800,000, Fisherton Gateway £3.2 million and Station Forecourt £5.3 million.

The Heritage
Living project involves
redeveloping a vacant listed
building and creating a number
of apartments in unoccupied spaces
above shops, to encourage investor
confidence to redevelop sensitive and
underused sites in the city's medieval
core. The project is being developed
in partnership with Salisbury City
Council and independently of the
other two projects. Updates

will be provided as the

scheme develops.

In June 2020 we consulted extensively as part of the bid preparation. More than 60 events were held and more than 2,000 people and organisations were consulted.

At the end of 2021 we asked residents and businesses in the Fisherton Street area to complete a survey so that we can understand how Fisherton Street is being used for access, deliveries, parking etc. The results of the survey will inform the design going forward.

The design has now progressed sufficiently for us to consult again on more detailed proposals.

CAF consultation 60+ events 2000+ people consulted This consultation will focus on two of the three projects, namely Fisherton Gateway and Station Forecourt, which are being progressed concurrently.

Survey of servicing needs

53morecourt



FHSF fund announced Jul 2019 Bid submissio Jul 2020 Provisional funding award Dec 2020

4

Grant offer letter Jun 2021 Design commenced Jul 2021 Public consultation launched Mar 2022

# **Strategic objectives**



### These are the strategic objectives of the schemes.

#### Ensure a great experience on the high street

Enabling and promoting increased vibrancy within the city centre, supporting 'experience' visits, encouraging return visits, increased footfall and spend.

#### **Tourist destination**

Supporting and enhancing the city's reputation as a destination of choice for the tourism industry by highlighting the city's heritage and making use of its proximity to the Stonehenge World Heritage Site.

#### Bring young people into the city

Supporting a diverse city centre economy which draws in young people to live, work and socialise, and encourages them to stay in the city.

#### Support businesses growth

Enabling existing and new businesses to thrive in the city.







### **Wider context**





**Visitors arriving** by train can struggle to find the best way to the city centre

Inadequate bus/coach parking

Poor sense of arrival for tourists







Improvements were supported by 88% of those who responded to the CAF consultation in June 2020

Lack of good quality pedestrian areas and waiting areas for tourists

## **Station Forecourt** emerging proposal

The enhanced public realm and improved wayfinding will encourage tourists and visitors into the city centre, increasing dwell time and increasing spend.



Corylus Colurna in soft landscape



Pyrus Calleryana 'Chanticleer' in front of station and central area

The redevelopment of the forecourt will provide more sustainable travel facilities such as bus stops, bicycle parking and improved walking and cycling access to the station, but it will also result in the loss of car parking spaces. We are working with SWR to identify a suitable location for replacement parking.





Central paving area



Paving bands



Paving to remaining pedestrian areas



Tactile paving at



Herbaceous

planting in soft







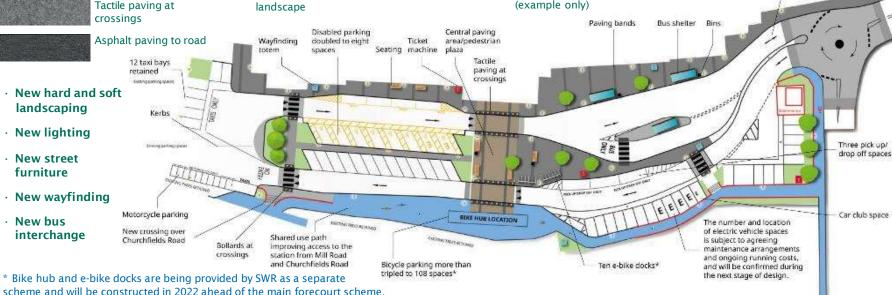







Wayfinding totem and finger post (example only)

It should be noted that the final selection of materials and street furniture will be based on the budget available and will be undertaken in consultation with key stakeholders who will also be responsible for the ongoing maintenance. Asphalt paving







On exiting the Station Forecourt, South Western Road and Fisherton Street is unwelcoming with narrow pavements and dominated by vehicles in the area.

South Western Road



**Fisherton Street** 



**Fisherton Street** 



The project
was initiated by
the Fisherton Street Traders
Association and the bid was
developed in collaboration with them.
Improvements were supported by 84%
of those who responded to the CAF
consultation in June 2020. 108 letters of
support were received with businesses
making up the largest number at 52.

### **Fisherton Gateway** emerging proposal

The enhanced public realm and improved pedestrian areas will make it easier, safer and more convenient to travel into the city centre, increasing dwell time and increasing spend.

· New hard and soft landscaping.

New street lighting.

New wayfinding.

· Widened footways.

New street furniture and footways decluttered.

Continuous footways at junctions providing a level crossing and giving pedestrians priority.

Access to Central Car Park is maintained.

· No change to blue badge spaces.

Lighting and handrailing to underpass improved

3 Options for

bus stops

Pedestrian crossing on raised table

Raised table at junction

Existing parking bays replaced

will be used as footway when

with loading bays. Loading bays

Raised table at buildout forming uncontrolled

crossing



Raised tables and buildouts positioned considering access to off-street parking and existing crossing points.

2 Options for 9

pedestrian

crossina

Loading bays on pavement to allow use by pedestrians when not in use.

3 Options

for parking

Raised table

at roundabout

· The design will be informed by the recent survey of

Raised continuous footway at North Street junction

> Prioritised give way marking at the buildout

Approach junction

footway at Summerlock

Raised continuous

Raised table at junction

Raised continuous footway at Malthouse Lane junction

servicing needs completed by residents and businesses.

Proposed kerb line

Proposed footway widening

Textured/paved area

Raised table at junction

Proposed kerbline flush with carriageway/footway

Existing footway

Raised paved area

Raised table

junction

at Dews Road

Existing kerb

Continuous footway at raised table

not in use

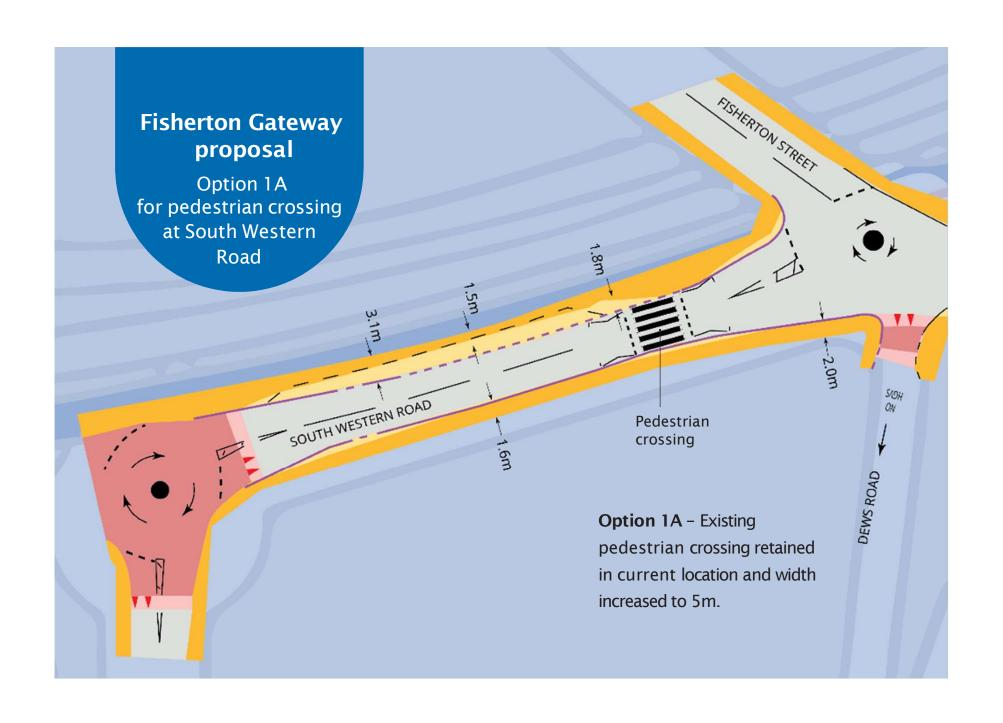
Carriageway resurfacing

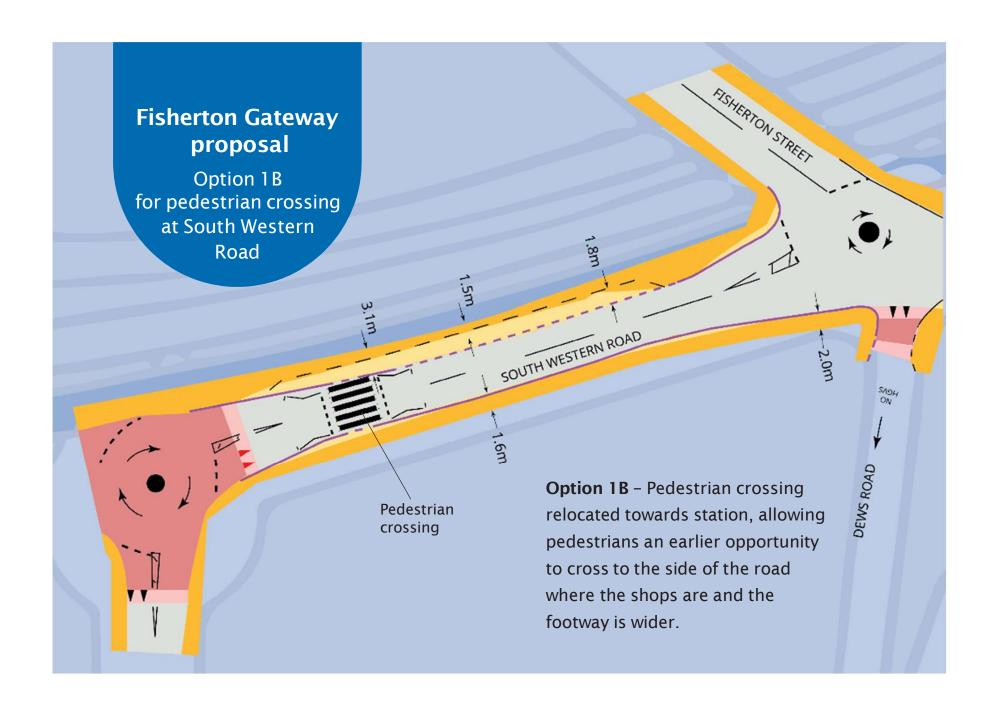


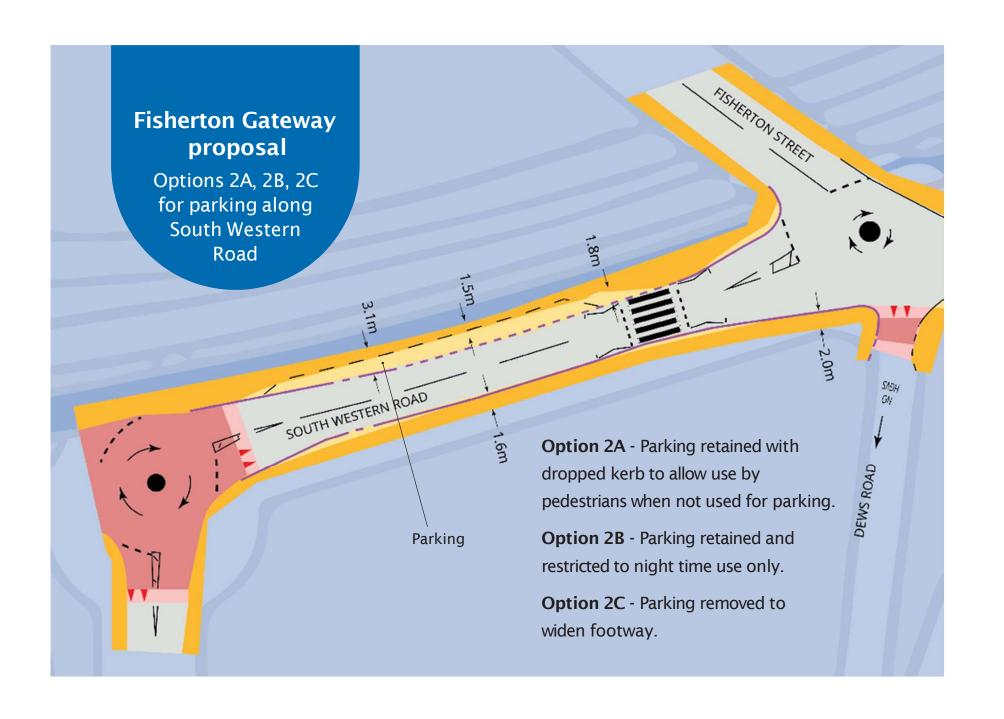
An enhanced hard and soft landscape and new street furniture will help to create a sense of place, a strengthened quality to the public realm and an overall sense of cohesiveness, linking areas together through a similar palette of materials.

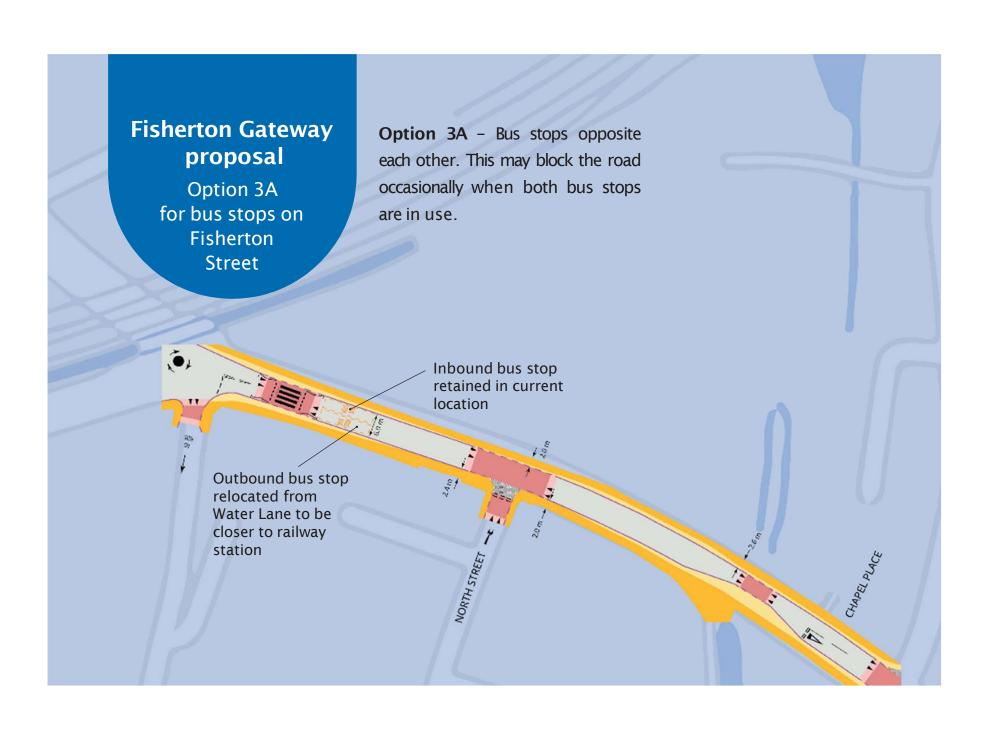


Rain garden planting Proposed Bespoke pedestrian guardrail bins Proposed asphalt paving to road Pyrus Calleryana Proposed rain 'Wrap' utility boxes Proposed bin with Proposed bollards 'Capital', garden providing recycling facilities with bespoke artwork ornamental a green buffer to enhance the setting from the roadway pear tree (example only) Three proposed Proposed Proposed cycle stands Proposed granite raised table - paving granite paving Granite granite Contrasting type to visually match the footway to to widened Raised table raised granite paved provide a continuous surface at roundabout footways tables parking bays Proposed to delineate use Proposed Granite paving granite raised Proposed street tree grilles table - paving for raised tables tree grilles type to visually (x3) and benches (x2) match the Proposed rain Proposed granite system to Asphalt paving to road garden and footway to raised table - paving existing tree provide a street tree type to visually continuous match the footway to surface Granite slab paving to provide a continuous Opportunity to 'wrap' utility widened footways boxes with bespoke artwork to enhance the setting Granite tactile paving at crossings (not shown on plan) Proposed bench to replace Contrasting Yorkstone paving, transition between existing It should be noted that the final selection of materials and granite paved proposed and existing paving loading bays to street furniture will be based on the budget available and will delineate use Granite drop kerb at crossings, raised be undertaken in consultation with key stakeholders who will tables and parking/loading bays also be responsible for the ongoing maintenance.

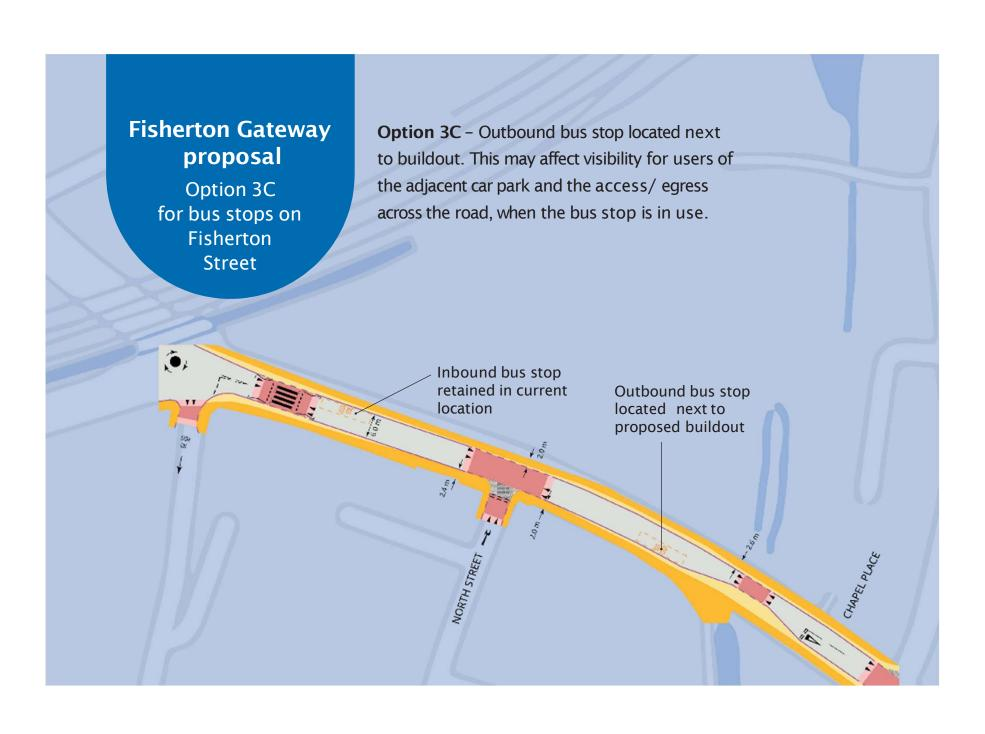






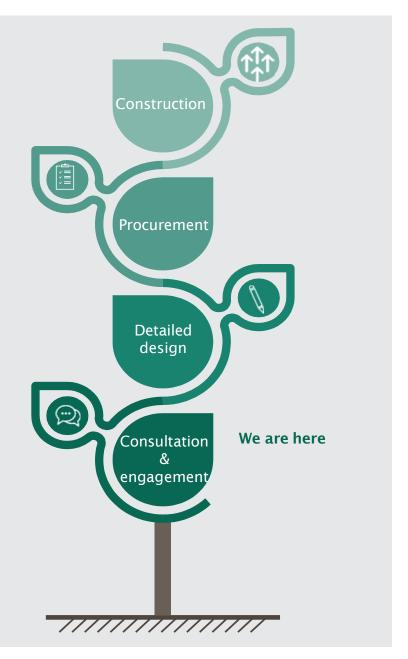






Next steps

- The responses to the scheme from the public and interested organisations will be considered as the proposals are developed further.
- This information and feedback, together with the servicing survey information, will be used to prepare the detailed design.
- · Construction is likely to start in early 2023 and is expected to take about a year.
- It should be noted that the dates are subject to third party approvals and may change if these take longer than anticipated.



How to give your views

You can find out more about the proposals and give your views by completing the survey by visiting the Wiltshire Council website at:

https://www.wiltshire.gov.uk/fhsf-salisbury

Or by emailing:

majorhighwayprojects@wiltshire.gov.uk

Or writing to:

Major Highway Projects Wiltshire Council Bythesea Road Trowbridge Wiltshire BA14 8JN Help us shape these projects by completing the survey!

The public consultation will run for just over 6 weeks and closes at **5pm on Tuesday 19 April 2022**.

#### **Events**

- 7 March Salisbury City Council
- 10 March Salisbury Area Board
- 16 March Public webinar
- 21 March Public webinar
- 22 March Presentation to Fisherton Street Traders
- 28 March Pop-up at Salisbury Library
- 30 March Public exhibition
- 4 April Pop-up at the station
- 5 April Hand out flyers on market day
- 6 April Pop-up at Five Rivers Health & Wellbeing Centre
- 7 April Public exhibition

Unstaffed stands at Amesbury, Durrington, Downton, Wilton and Salisbury libraries



Salisbury Area board meeting 10<sup>th</sup> March 2022









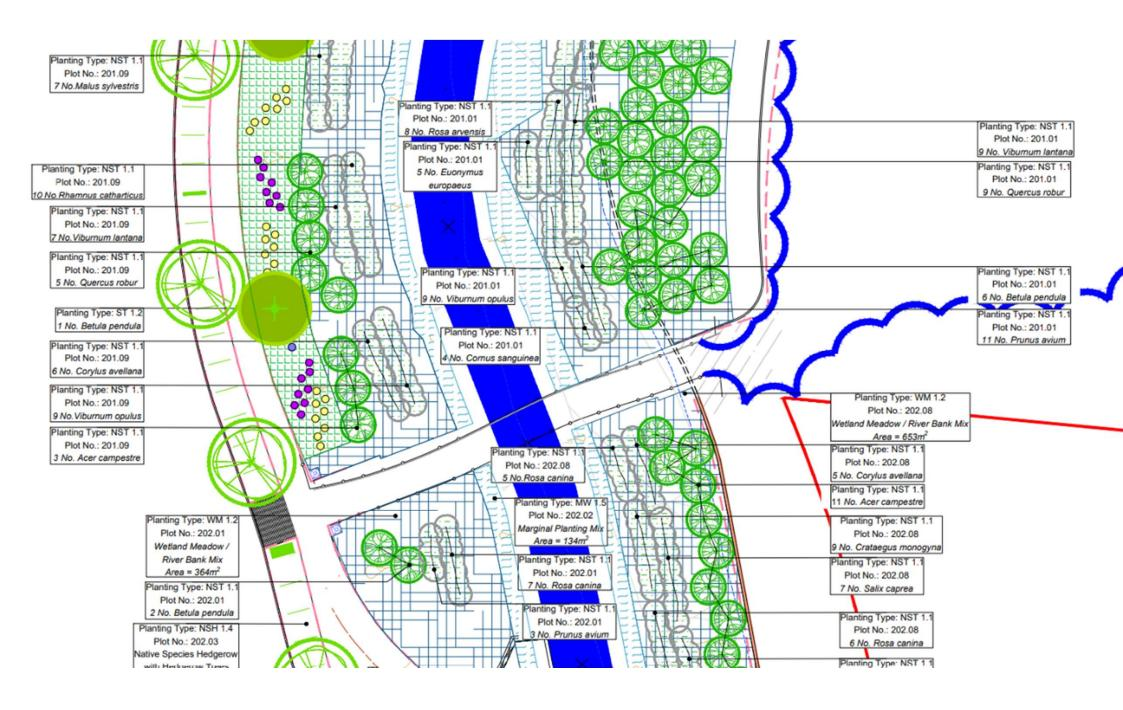












# Timetable for the Masterplan and Phase 1 of the River Park

- Enabling works started January 2022
- Main works commence May 2022
- Phase 1 construction complete December 2023

# **Funding position**

- Current estimate of total costs £23.4M (when slides produced!)
- Funding sources:
  - DEFRA £14.2M
  - LEP/Local Growth Fund £5.2M
  - National Highways £2.5M
  - Regional Flood and Coastal Committee £1M
  - DfE £0.5M



Vegetation clearance

- January/February



Water voles
Trapping and
translocating to
commence in
March



Play area consultation As part of the main works we will be removing the play area at Ashley Road in June this year. A new and improved play area will be provided on Ashley Road Open Space in summer/autumn 2023.



#### Have your say on

### **Ashley Road Play** Area and exercise equipment

As part of the Salisbury River Park scheme, a partnership project between the Environment Agency, Wiltshire Council and Salisbury City Road open space and Fisherton Recreation Ground. We want your ideas on how the new features could look and function.











